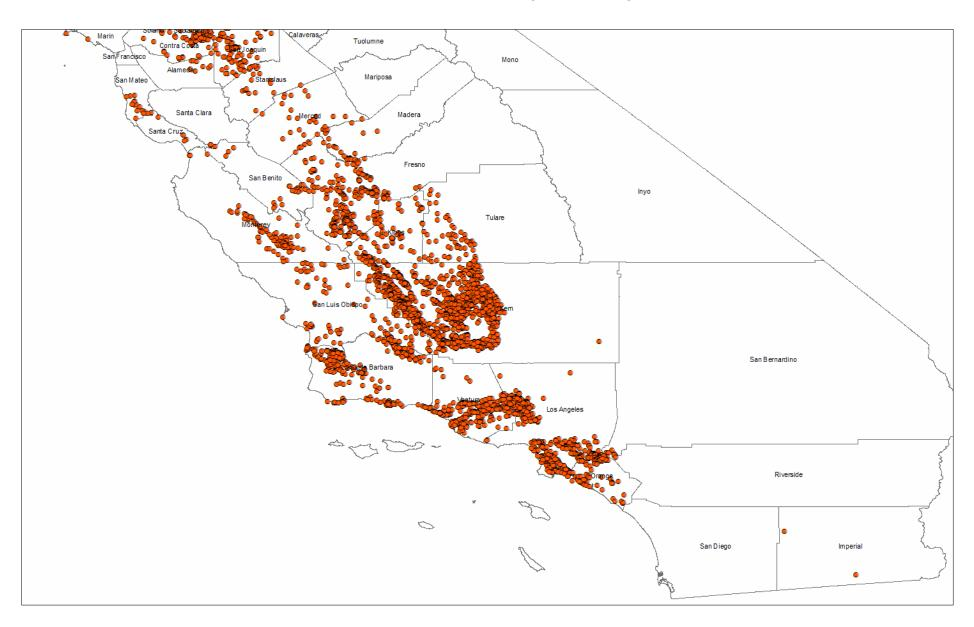
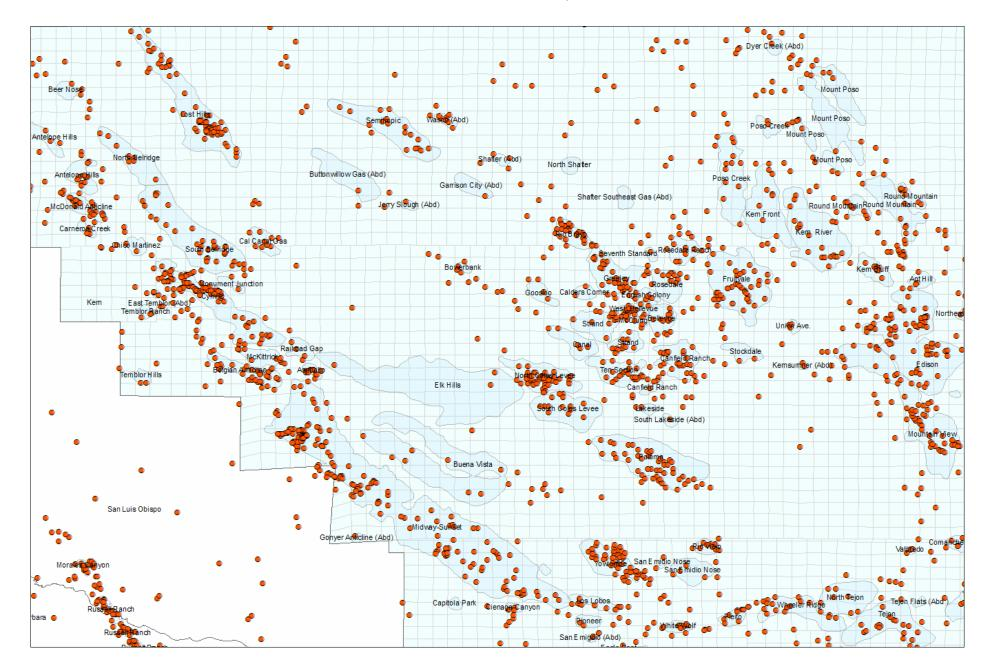


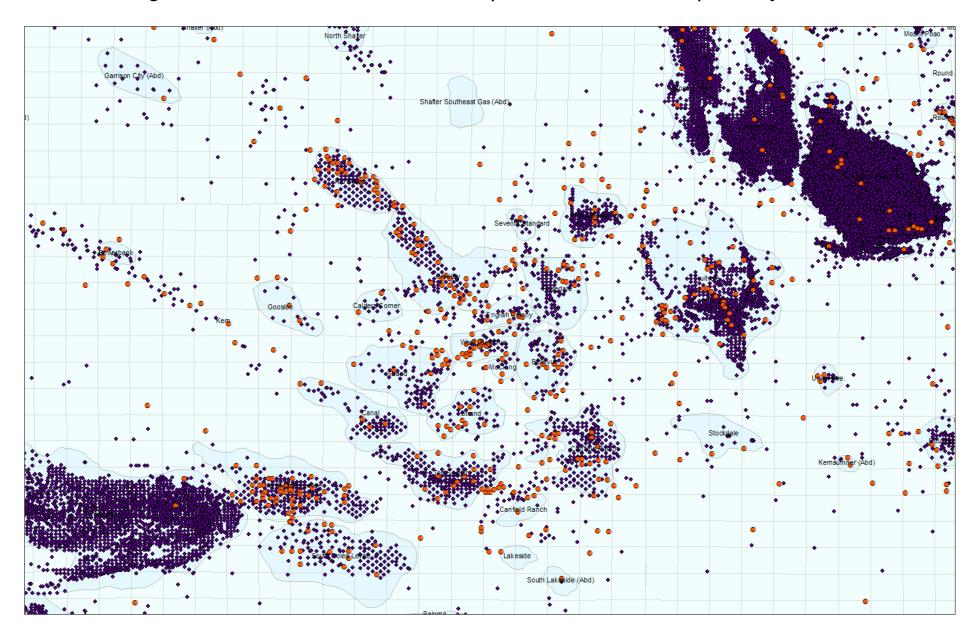
Wells with core samples in the San Joaquin Valley and other Southern California oil producing basins



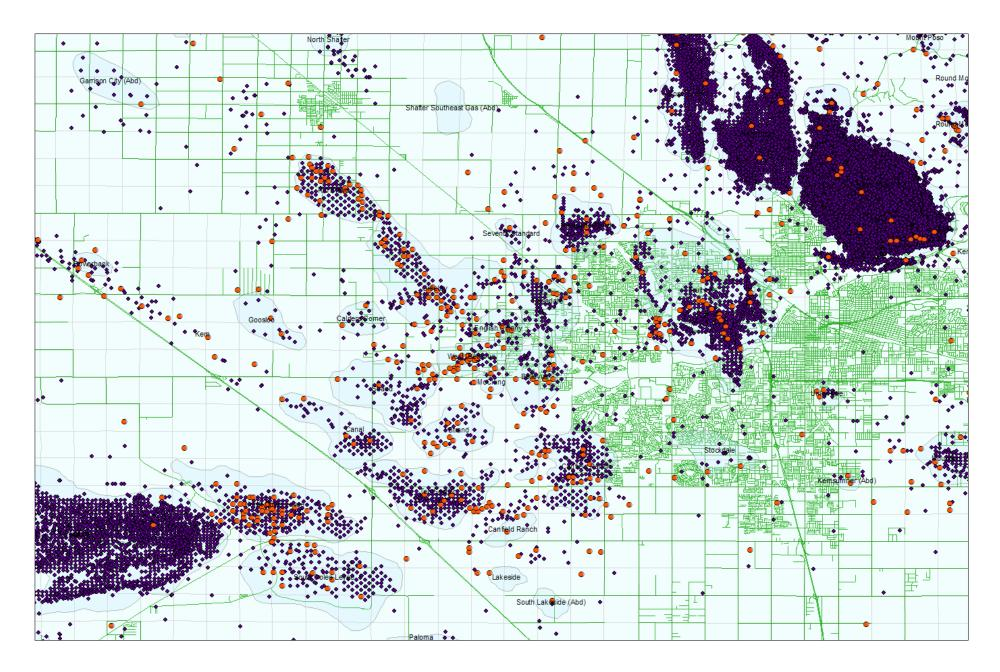
Details of Kern County oil fields



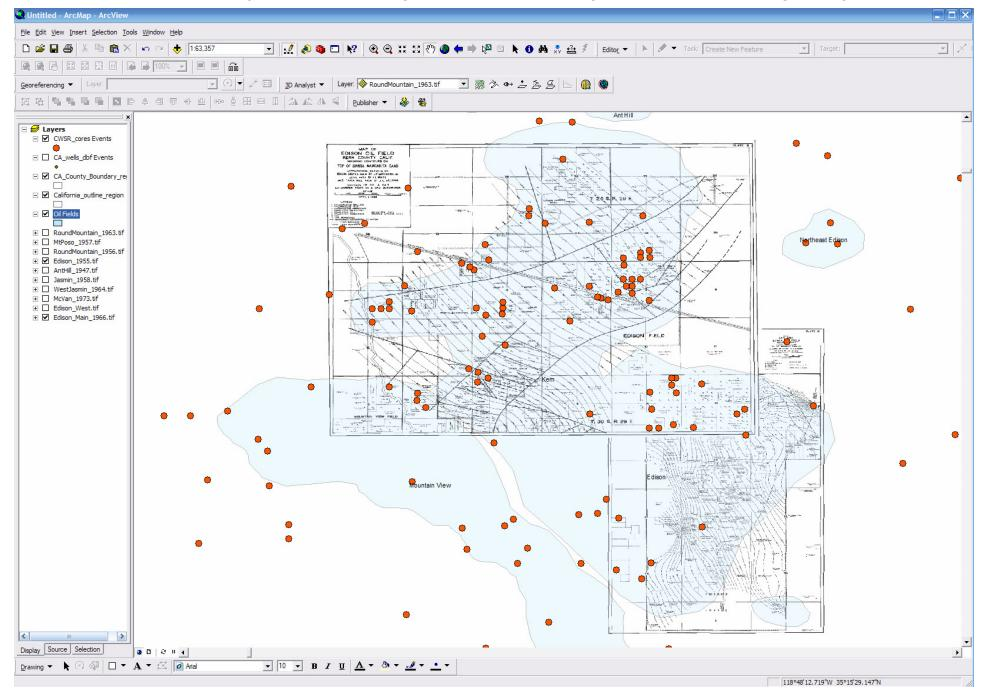
More detail in Kern County. Small dots are all wells in DOGGR database. Larger dots are wells with core samples at the Core Repository.



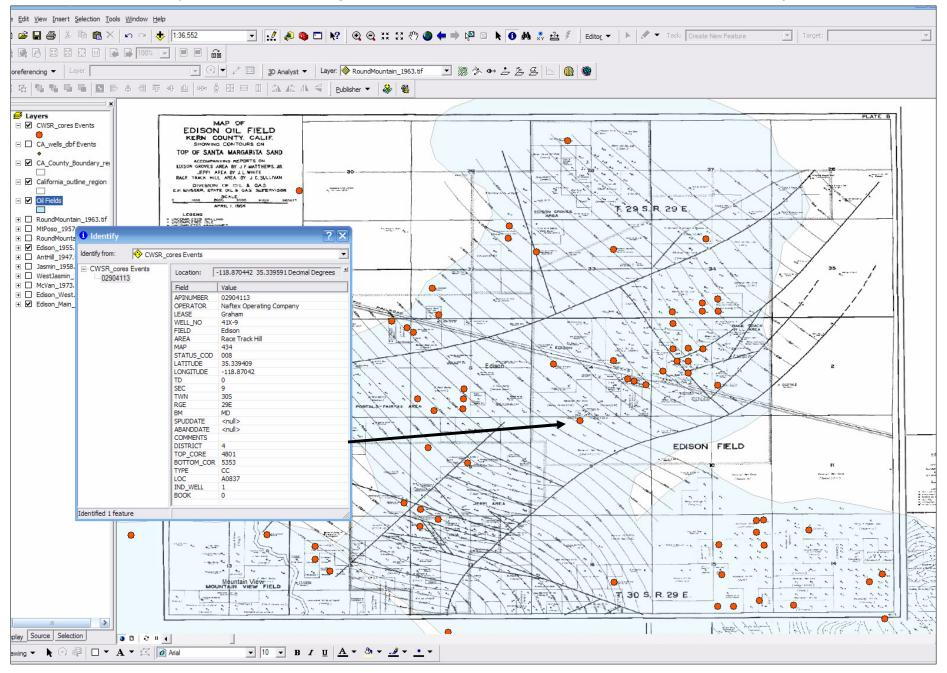
Roads added for reference



DOGGR field maps added and georeferenced to get more detailed geologic info



"Identify" tool used to get detailed information on each core sample



"Select Features" tool can be used to easily select all wells in a specific area. A list of selected wells can be exported and quickly emailed to customers.

